Restoring Floodplain Connectivity Along the Klickitat Haul Road: Technical Approach and Results



Will Conley, Hydrologist / Watershed Restoration Specialist YN Fisheries Program, Klickitat Field Office PO Box 215, Klickitat, WA 98628

2011 Klickitat / White Salmon Science Conference

Presentation Objectives

- "Haul Road" project background
- Overview of technical assessment
- Overview of design
- Results of Phase 1 and 2 restoration
- Discuss challenges

Reach Background and Significance

- Some of the best rearing and spawning habitat in the mainstem Klickitat River occurs between river miles 20 and 32.2:
- Greatest channel complexity and the least amount of floodplain infrastructure in lower Klickitat River.
- Provides critical spawning, migration and rearing habitat for winter and summer steelhead (ESA-Threatened), Chinook salmon (spring and fall runs), and coho salmon.
- Provides a high proportion of the basinwide spawning habitat for all three species, accounting for roughly 30%, 51%, and 38% of the annually observed spawning basinwide for steelhead, fall Chinook, and coho respectively.
- A private valley-bottom road embankment constitutes the only local alteration of river and floodplain processes.

Relevant History

1930s: RR embankment constructed 1950s: embankment converted to trucking road early 1990s: Klickitat Mill closes 1996: flooding washed-out several portions of road early 2000s: first site visit between YNFP and owner to discuss restoration (facilitated by WDFW) 2002: YNFP begins quantitative assessment work 2003: YNFP partners with Columbia Land Trust for implementation <u>2004</u>: first grant awarded (Phase 1 SRFB) 2005: second grant awarded (Phase 2 SRFB) <u>2007</u>: CLT acquires ownership of Haul Road 2009: Dead Canyon embankment removed; Phase 1 complete 2010: approximately 6700 l.f. of floodplain restored winter 2011: re-planting; Phase 2 complete

Partnership

The project is a partnership between Columbia Land Trust and the Yakama Nation Fisheries

- <u>Columbia Land Trust</u>:
 - Responsible for acquisition effort and is current owner
 - Lead for planning, administration, and stewardship
- <u>The Klickitat Watershed Enhancement Project</u> (sponsored by YNFP and funded by BPA):
 - Technical lead for assessment, design, and construction oversight
 - Also provided grant-writing, permitting, and planning support

Assessment

Road segments delineated in the field based on 7 criteria:

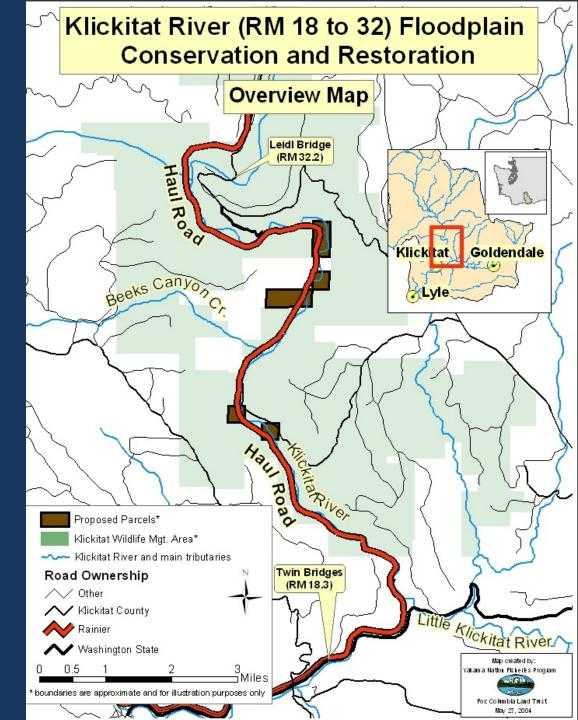
- Presence of floodplain landward of embankment
- Embankment contact with Klickitat R. main/side channel
- Bedrock presence immediately landward of embankment
- Bedrock projecting from toe of embankment
- Undisturbed hillside projection relative to embankment toe
- Major changes in the composition of the embankment face
- Degree to which the embankment is intact

Attributes such as erosion risk, encroachment by flow frequency, vegetation cover, evidence of historic repair, et al. were also collected



<u>Downstream End</u>: "Twin Bridges" of SR 142

<u>Upstream End</u>: vicinity of "Truck Shop" near Leidl Br.



Assessment - Results

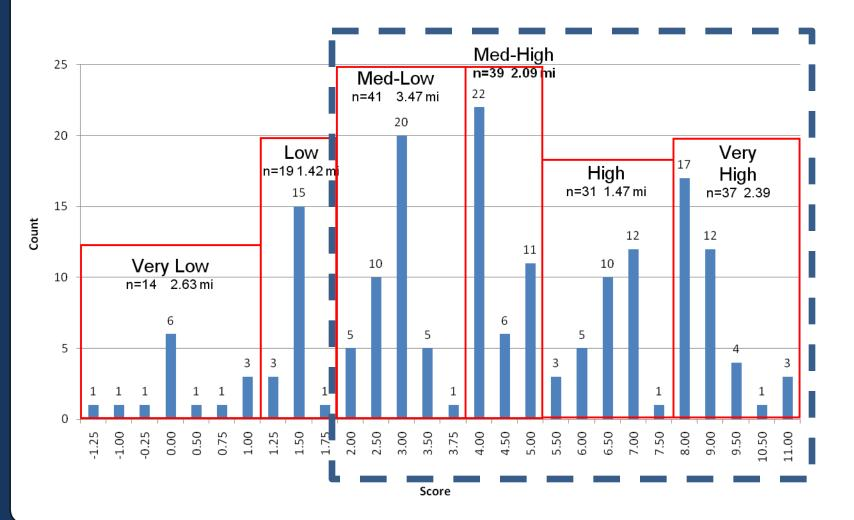
- 181 segments delineated along 13.47 miles inventoried
- 179 segments totaling 11.73 miles occurred in the valley bottom of the Klickitat River and its tributaries
- 107 segments totaling 6.58 miles (56.1% by length) had contact with a primary or secondary channel of the Klickitat River.
- Geomorphic effects manifested in four ways:
 - Isolation of side channels and floodplains
 - Filling of active channel
 - Altering composition of channel margins
 - Preventing hillslope contact

Prioritization

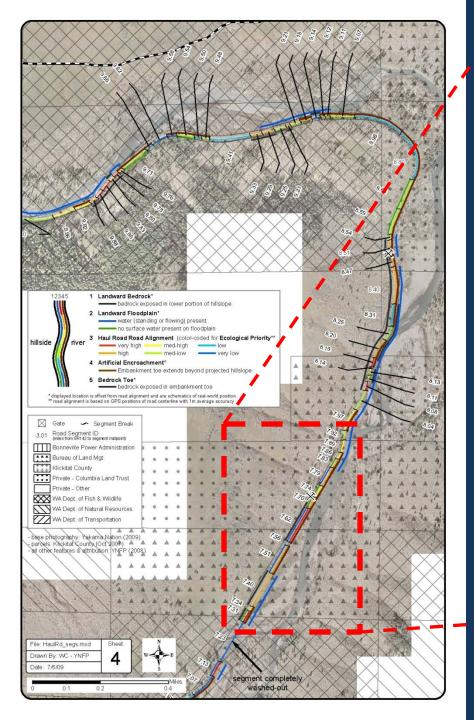
Condition	<u>Value</u>	<u>Score</u>	<u>Modifying</u> <u>Condition</u>
Landward Floodplain (without water present)	Land	2	
Landward Floodplain (water present)	Water	4	
Landward Bedrock	у	3	
Floodplain encroachment (inundation frequency)	<1.4	3	
Floodplain encroachment (inundation frequency)	5	2	
Floodplain encroachment (inundation frequency)	10	1	
Floodplain encroachment (inundation frequency)	25	0.75	
Floodplain encroachment (inundation frequency)	50	0.5	
Floodplain encroachment (inundation frequency)	100	0.25	
Erosion Risk	vhigh	3	
Erosion Risk	high	2	
Erosion Risk	med	1	
Erosion Risk	low	0.5	
Hillslope Projects beyond embankment toe	у	-1	LWBR = "n"
Bedrock Exposed In Embankment Toe	у	-2	


Prioritization

Haul Road Segments - Ecological Priority Groups



Med-low and higher encompass nearly 100% of segments isolating floodplain and bedrock from the river as well as medium erosion risk and higher.





Treatment Specifications - Example

BREACH	Similar to FILL REMOVAL but only occurring at two or more sub-segments. Unless otherwise specified embankment materials will be removed from the upstream and downstream ends of a segment to a depth where 1) bedrock is encountered, 2) that matches adjacent floodplain elevations, or 3) the height of the perennial vegetation line in the vicinity of the OHW along the face of the embankment (whichever encountered first). The removed portion shall be no less than 100' from toe to toe measured along the road's centerline. Slope transitions at either end of a BREACH shall be evenly graded and no steeper than 3:1. Includes EROSION CONTROL.
DISPOSAL	Location that will receive material from another segment. Material will be graded into existing contours, revegetated, and abandoned. Includes EROSION CONTROL.
FILL REMOVAL	Unless otherwise specified embankment materials will be removed for an entire segment to a depth where 1) bedrock is encountered, 2) that matches adjacent floodplain elevations, or 3) the height of the perennial vegetation line in the vicinity of the OHW along the face of the embankment (whichever encountered first). Slope transitions at either end of a FILL REMOVAL area shall be evenly graded and no steeper than 3:1. Includes EROSION CONTROL.
PULLBACK	Involves re-sloping of an embankment face. Unless otherwise specified, it shall be assumed that the embankment face to be treated is on the riverward side of the road. Embankment face shall be re-sloped no steeper than 2:1. Existing woody vegetation in vicinity of toe shall be left intact. Remove rip-rap from embankment toe where possible without damaging trees. A small bench or terrace suitable for foot traffic and no wider than three feet shall be graded into the slope at approximately the elevation and alignment of the existing roadway. Includes EROSION CONTROL.
RECONTOUR REMOVE ASPHALT	Involves re-shaping embankment to match adjacent topography. Generally, will involve resloping embankment face to a continuous slope between top of cut bank and 1) toe of embankment or 2) the height of the perennial vegetation line in the vicinity of the OHW along the face of the embankment (whichever encountered first), not to exceed 2:1. Remove rip-rap from embankment toe where possible without damaging trees. Includes EROSION CONTROL. All asphalt and petroleum-stained subgrade shall be removed and transported to location specified in PLAN. In absence of further subgrade treatment includes ripping of subgrade to a depth of at least 2 feet below finished grade and
	EROSION CONTROL. Tributary Crossing Culvert Removal (Type N or U waters) - in all instances asphalt and fill shall be removed at least to the
REMOVE CULVERT - TRIB_NU	depth of the culvert invert. The culvert shall be removed and stockpiled along either segments 0.85 (for culverts associated with Work Groups I1, I2, and L1-L6) or 11.58 (for culverts associated with Work Groups I3 and U1-U5), and slopes graded no steeper than 2:1. Subgrade materials shall be re-shaped such that the toe width of the stream as it passes through the embankment is greater than or equal to the toe width of the stream upstream of the culvert inlet. Bank lines will be extended through embankment with slopes above the banks recontoured no steeper than 2:1. Includes EROSION CONTROL.
REMOVE CULVERT - TRIB_SF	Tributary Crossing Culvert Removal (type S or F waters) - see accompanying drawings. Culvert shall be removed and stockpiled along either segments 0.85 (for culverts associated with Work Groups I1, I2, and L1-L6) or 11.58 (for culverts associated with Work Groups I3 and U1-U5). Includes EROSION CONTROL.
REMOVE CULVERT - XDrain	Cross-drain culvert removal - Unless otherwise specified, in all instances asphalt and fill shall be removed at least to the depth of the culvert invert. The culvert shall be removed and stockpiled along either segments 0.85 (for culverts associated with Work Groups I1, I2, and L1-L6) or 11.58 (for culverts associated with Work Groups I3 and U1-U5), and slopes graded no steeper than 2:1. Includes EROSION CONTROL.

Work Plan - Example

Station	Sed ID	Work Group		Treatment	Subgrade Destination	Asphalt Destination
375+85	7.13		REMOVE ASPHALT; FILL REMOVAL to match adjacent floodplain; dispose subgrade materials at segment 7.07	FILL REMOVAL	7.07 Disposal Area	0.85 Stockpile
376+18	culvert	L1	REMOVE CULVERT	REMOVE CULVERT - TRIB_NU	7.07 Disposal Area	0.85 Stockpile
377+97	7.23		washed-out; temporary access across side channel and floodplain REMOVE ASPHALT; FILL REMOVAL to match adjacent floodplain;	ACCESS	n/a	n/a
388+92	7.31	12	haul excavated subgrade material to 7.40 ditch/hillside; includes small patch of asphalt at upstream end of seg 7.23 REMOVE ASPHALT; RECONTOUR to match adjacent floodplain	FILL REMOVAL	7.40 Disposal Area	0.85 Stockpile
390+85	7.34	12	(transition between 7.31 and 7.40); haul excavated subgrade material to 7.40 ditch/hillside REMOVE ASPHALT; where riverward lip of fill is steeper than 2:1,	FILL REMOVAL	7.40 Disposal Area	0.85 Stockpile
391+75	7.40	12	PULLBACK from perennial vegetation line (exclusive) near embankment toe; grade subgrade materials from adjacent segments into ditch/hillside and RECONTOUR	DISPOSAL	grade-out within segment	0.85 Stockpile
397+74	7.51		REMOVE ASPHALT; FILL REMOVAL - grade remaining surface between waterline of landward ditch and riverward embankment toe		7.40 7.56, and 7.62 as necessary grade-out along top of remaining embankment	0.85 Stockpile
397+88	culvert	12	REMOVE CULVERT (will occur as part 7.51 treatment)	REMOVE CULVERT – Xdrain	7.40 Disposal Area	0.85 Stockpile
402+76	7.56		REMOVE ASPHALT; RECONTOUR - grade materials into landward alluvial fan	PULLBACK	toe of alluvial fan (adjacent) Grade lower 230 l.f.	0.85 Stockpile
403+30	7.62	12	REMOVE ASPHALT; BREACH upstream end and grade excavated materials onto remaining embankment. Downstream BREACH shall consist of RECONTOURing lower 230 l.f. of segment into hillslope toe		into toe of hillside; grade materials from upstream breach uniformly onto remaining embankment	0.85 Stockpile
409+50	7.70	12	REMOVE ASPHALT; FILL REMOVAL even with riverward floodplain; remove landward fill to a line approximately 75' landward of embankment toe; grade excavated materials uniformly into hillslope toe ~410+40 to 413+60)	FILL REMOVAL	hillslope toe between ~410+40 and ~413+60	0.85 Stockpile
411+47	7.74	12	REMOVE ASPHALT; FILL REMOVAL even with riverward floodplain; remove landward fill to a line approximately 75' landward of embankment toe; grade excavated materials uniformly into hillslope toe ~410+40 to 413+60)	FILL REMOVAL	hillslope toe between ~410+40 and ~413+60	0.85 Stockpile

Segments Currently Excluded

Extended areas not currently planned for treatment to facilitate recreational access:

- Approximately the lower 2 miles (Twin Bridges to ~1/2 mile above Little Klickitat confluence)
- Approximately the upper 1.75 miles (Truck Shop to Dead Canyon)

Phase 1

• Completed in 2009

 CLT acquired approximately 480 acres of floodplain, riparian and associated upland as well as the road itself

 Removal of a cross-valley embankment and trestle across Dead Canyon Creek.

Dead Canyon RR Embankment

- Abandoned when converted to truck road (~1950s)
- Cross-valley embankment constricted flow
- Seasonal pool associated with abutment scour caused routine O. mykiss mortality



Dead Canyon - Treatment

- 570 l.f. of cross-valley embankment removed -graded into adjacent borrow ditches, or -end-hauled and graded into approaches
- Trestle and abutments removed
- Channel graded to match stream profile (and eliminate false-attraction of pool)
- Pullback of 2800' l.f. of embankment (south approach)

Dead Canyon - Results

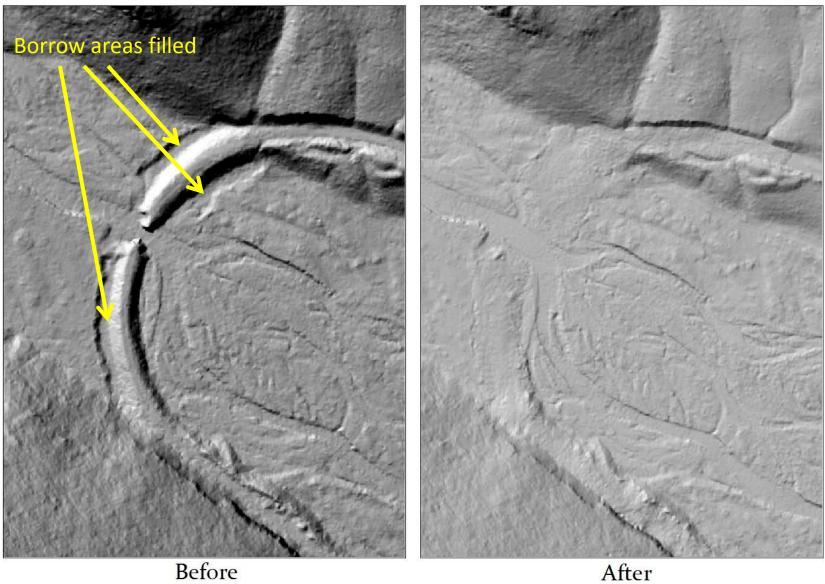








Dead Canyon - Results





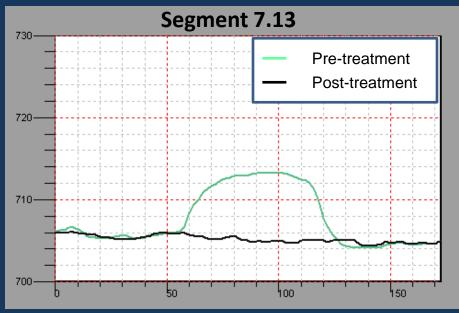
Imagery courtesy of Columbia Land Trust

Phase 2

Completed in 2011

- Approximately 6700 l.f. of embankment graded to enhance riverine and floodplain function:
 - Construction of ~1780' of floodplains channel
 - Construction of 11 woody debris jams
 - Restore deformability of channel margins to permit lateral channel migration and serve as long-term LWD source
 - Restore hillslope interaction
- Removed asphalt from 4.5 miles of floodplain road

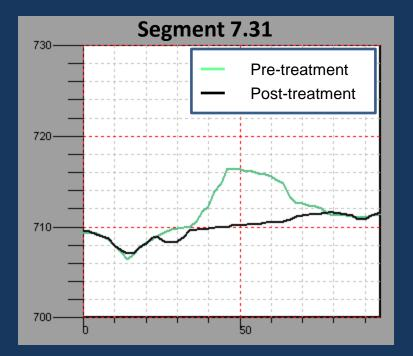





Constructed floodplain inundated at ~2-year recurrence flow (Jan 2011)



Segment 7.31





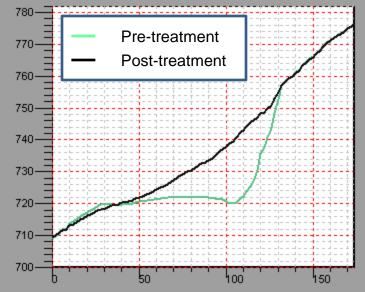


floodplain channel constructed for spatial diversity, flood conveyance, and future capture (i.e. not built as 1° fish habitat)

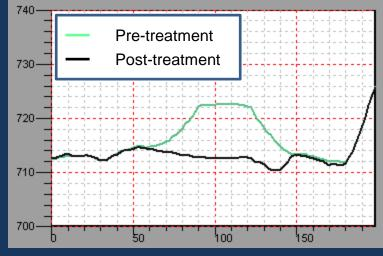


Segs 7.40 & 7.51

Segment 7.40 (background)



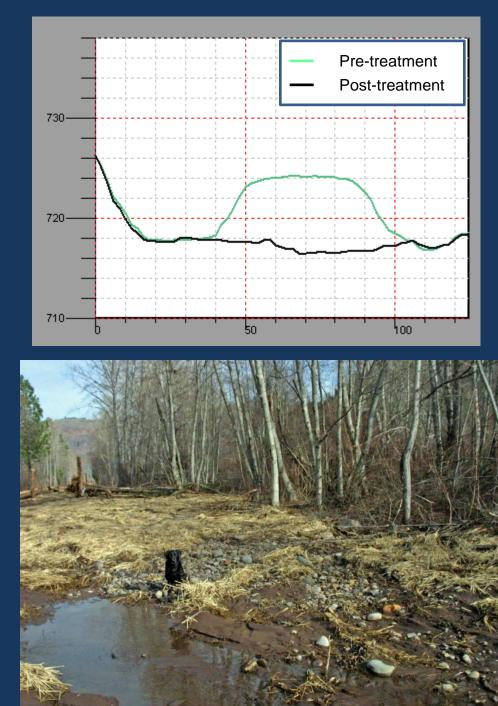
Segment 7.51 (foreground)



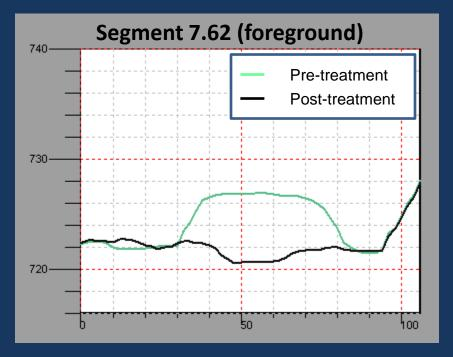


Segment 7.56

Overbank flow from ~3.5 year recurrence event inundated constructed floodplain (Jan 2011)



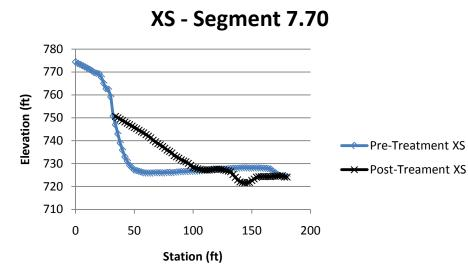




floodplain channel constructed for spatial diversity, flood conveyance, and future capture (i.e. not built as 1° fish habitat)



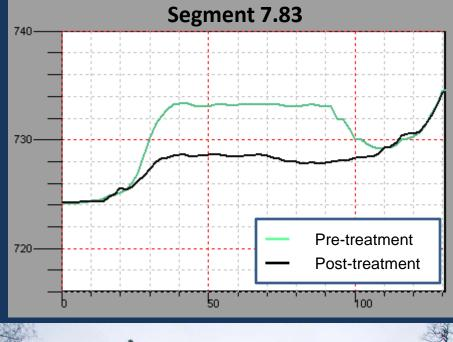






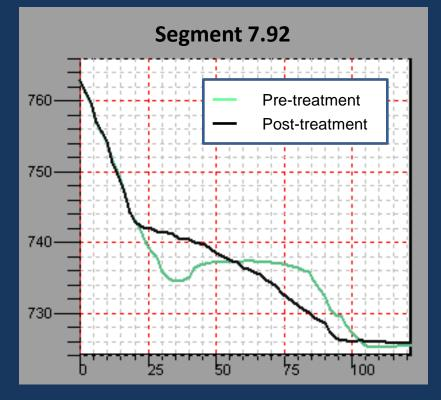
Segment 7.83

High water mark from ~3.5-year recurrence flow (Jan 2011) approximately 0.5' from topping breach constructed to flow at a 3 to 5 year flood





Segment 7.83





Challenges

- <u>Funding</u> grant-based
- <u>Permits</u> Klickitat County took an unusually long time to issue the Shorelines Exemption causing the 2009 work window to be missed
- <u>Public</u>
 - Vandalism of survey points
 - Disregard for temporary closures
- Lack of pre-road info



Haul Road Project Summary

- Is a partnership between Columbia Land Trust and YNFP
- CLT acquired ~ 480 acres of land and >14 miles of road
- ~6700 l.f. of embankment have been re-contoured to:
 - Restore channel complexity and floodplain access
 - Restore deformability of channel margins
 - Restore hillslope interaction
- Asphalt removed from 4.5 mi. of floodplain road
- 570 l.f. of cross-valley embankment removed
- Pullback of 2800' l.f. of embankment
- Many Phase 2 segments have already been inundated, in some cases multiple times
- Remaining segments anticipated for treatment by 2015

Acknowledgements

Columbia Land Trust

- Lindsay Cornelius
- Ian Sinks

• Cherie Kearney

Yakama Nation

- Ralph Kiona
- Deanna Lamebull

- David Lindley
- Susie Tynan

<u>Salmon Recovery Funding Board</u> • funding via RCO Project #s 04-1715 and 05-1594

<u>Bonneville Power Administration</u>
funding via Project # 1997-056-00

Questions?